
Stand by:

The future is coming...



Dan Burden, Founder of Walkable Communities, Inc.
Partner And Senior Urban Designer with Glatting Jackson Kercher and Anglin




Dan has learned to see the world through the lens of his camera, carefully picking subjects of interest to illustrate his view of the world.

There is a saying among National Geographic photographers.

"National Geographic photographers stand on top of the garbage cans to photograph the flowers ... while Life magazine photographers stand in the flowers to photograph the garbage cans."





"What is the first thing an infant wants to do and the last thing an older person wants to give up?"

Walking is the exercise that does not need a gym. It is the prescription without medicine, the weight control without diet, and the cosmetic that can't be found in a chemist. It is the tranquilizer without a pill, the therapy without a psychoanalyst, and the holiday that does not cost a penny. What's more, it does not pollute, consumes few natural resources and is highly efficient. Walking is convenient, it needs no special equipment, is self-regulating and inherently safe.



A walkability plan must set a stage for all other modes of transportation to work, including transit. If people cannot walk then transit remains ineffective.

. **!!**



Our cars matter But







Our People Come First







"How can you know what to try with traffic until

"Automobiles are often conveniently tagged as the villains responsible for the ills of cities and the disappointments and futilities of city planning. But the destructive effects of automobiles are much less a cause than a symptom of our incompetence at city building.

The simple needs of automobiles are more easily understood and satisfied than the complex needs of cities, and a growing number of planners and designers have come to believe that if they can only solve the problems of traffic, they will thereby have solved the major problems of cities.

Cities have much more intricate economic and social concerns than automobile traffic. How can you know what to try with traffic until you know how the city itself works, and what else it needs to do with its streets? You can't."

Jane Jacobs, Death and Life of Great American Cities, 1961



Not Walkable

High Car Dependency

Serious Congestion



Walkable

Low Car Dependency

Moderate Congestion








BIRDS EYE VIEW OF ALEXANDRIA, YA











* CANINE CONSTITUTIONAL



A firtisk walk in the park keeps Matey B in shape between dog to give her 3-year-old Doberman his regular sections. They shows. His owner, Calumbus resident Cathy Stombo, get up early typically og 15 miles it Berliner Park.







If it weren't for the damn pedestrian there would be no traffic problem in Los Angeles...

... circa 1972, Los Angeles Traffic Engineer

Compact villages and a strong civilian presence is the only solution to our traffic problems...

... circa 1995, San Diego Traffic Engineer



People once fled cities ... for their health ...





Today people are returning to cities ...

... for their health

Portland, Oregon









People are Happiest when there are many others around.

Victoria, British Columbia

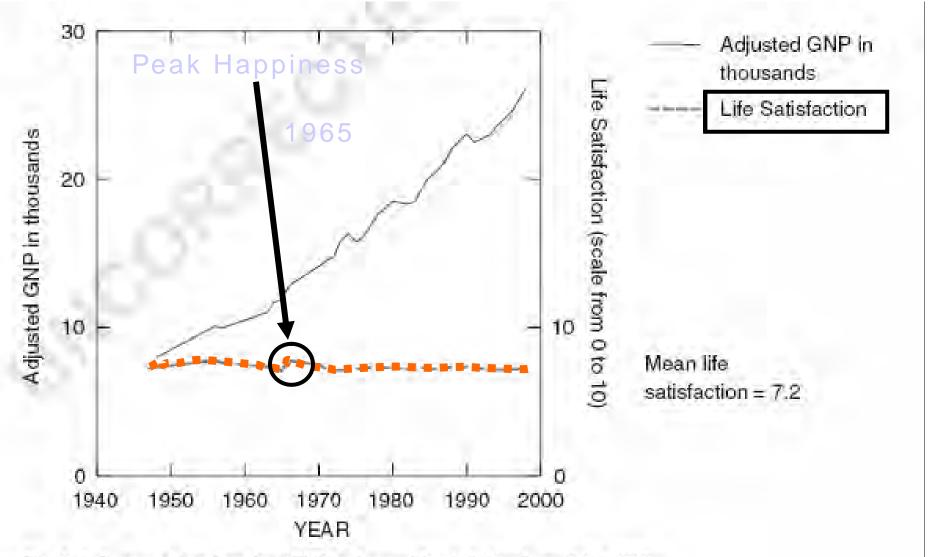


Fig. 1. U.S. gross national product (GNP) and mean life satisfaction from 1947 to 1998.

So what makes societies happy?

Feelings of well-being are determined as much by status and social connectedness as by income. Richer people are happier than poor people, but societies with wider income gaps are less happy on the whole. People who interact more with friends, family and neighbours are happier than those who don't.




Recent studies on life satisfaction show that commuting makes people more unhappy than anything else in life.

"There are a few things we can agree on about happiness," he says. "You need to fulfill your potential as a human being. You need to walk. You need to be with other people. Most of all, you need to not feel inferior. When you talk about these things, designing a city can be a very powerful means to generate happiness."



...From a recent article on Enrique Penalosa, former Mayor of Bogota, Columbia









Last year car buyers ranked fuel economy 17th on their list of priorities, just below cup holders and the car's stereo system, according to a survey by CNW Research, a respected automotive market analysis firm.

Newsweek, April 08







Sustainable Transportation

Sustainable Transportation is about meeting present transportation needs without compromising the ability of future generations to meet their needs."

The concept of sustainable transportation is a reaction to things that have gone radically and visibly wrong with current transportation and land use policy, practice and performance over the last half of the twentieth century. In particular unsustainable transportation consumes more energy and creates pollution and declining service levels despite increasing investments.

It delivers poor service for specific social and economic groups. It reduces happiness. It raises the cost of personal transportation to 20% of a family budget and takes time away from family time and ties. Indirectly, it increases health care to 15-20%

Why we cannot build our way out of traffic



Vehicle miles traveled (VMT) around the U.S. have increased by 70 percent over the last 20 years, compared with a two percent increase in new highway construction. The U.S. General Accounting Office predicts that road congestion in the U.S. will triple in 15 years even if capacity is increased by 20 percent.


Traffic is growing about five times faster than the growth in population.

(Data compiled for a report to the U.S. Department of Transportation in 2006 written by Stephen Polzin, (transportation researcher at the University of South Florida in Tampa.)

"There is No There There"


...Gertrude Stein

Houst on, Texas




Fifty percent of all American cities are now under concrete and asphalt.

(In Los Angeles it is now 66 percent.)













Five keys to Success of Walking

Security
Convenience
Efficiency
Comfort
Welcome



Ten Steps To Walkability

Compact, lively town center

Low speed streets, distributed volumes

Fine grained streets, many trails, transit links

Neighborhood schools and parks, within one quarter mile or one eighth mile



Public places with inviting features: benches, restrooms, shade, water and art

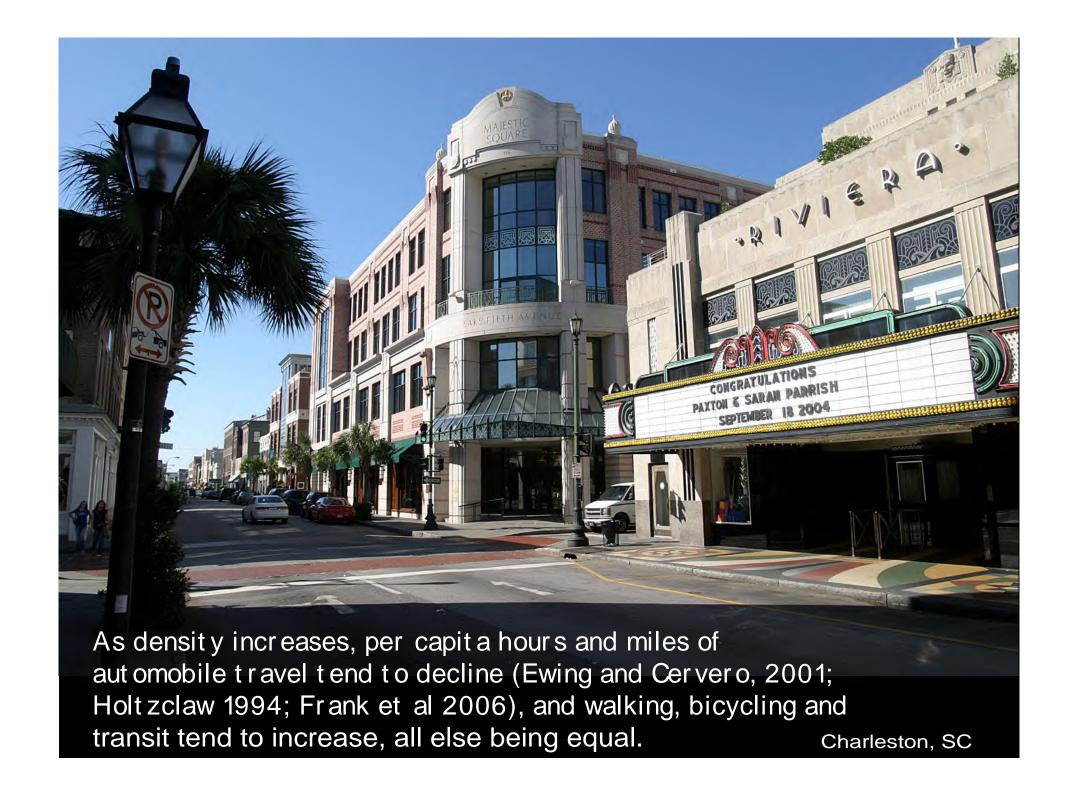
Convenient, safe and efficient crossings

Many people of all ages and abilities walking many hours

Celebrated public space and public life, parades, markets, festivals, awards

Land use and transportation partnerships

Affordable, inspiring, well maintained streets and homes.






Seattle starts a new pedestrian or cycling project each six hours ... over 500 per year.


Seattle responds to citizen complaints within 48 hours. Always!

A recent study in Seattle found that each quartile increase in residential density corresponded with a 23 per cent increase in the odds of walking for non-work travel. (King County ORTP, 2005).

Seattle, Washington



Density relates with travel behavior by affecting distances between destinations and the portion of destinations that can be reached by active modes (walking and cycling). A concentration of jobs and households makes transit more viable and provides the critical mass necessary for supporting retail development.



Developers no longer block access to those places people want to reach.





Streets must become "right-sized" for their greater mission.





Streets must support retail with the Smart Tools, such as road diets.






Intersection confluences" are solved by building network



Chico, CA Nord Avenue



Chico, CA Nord Avenue





Walls come down and buildings honor streets





Buildings no longer "moon" the street





Strip centers are replaced with town squares, destinations are a walkable scale





Empty "placeless" space becomes lovable and loved.





Streets undergoing reconstruction become attractive, respectful and function for all users

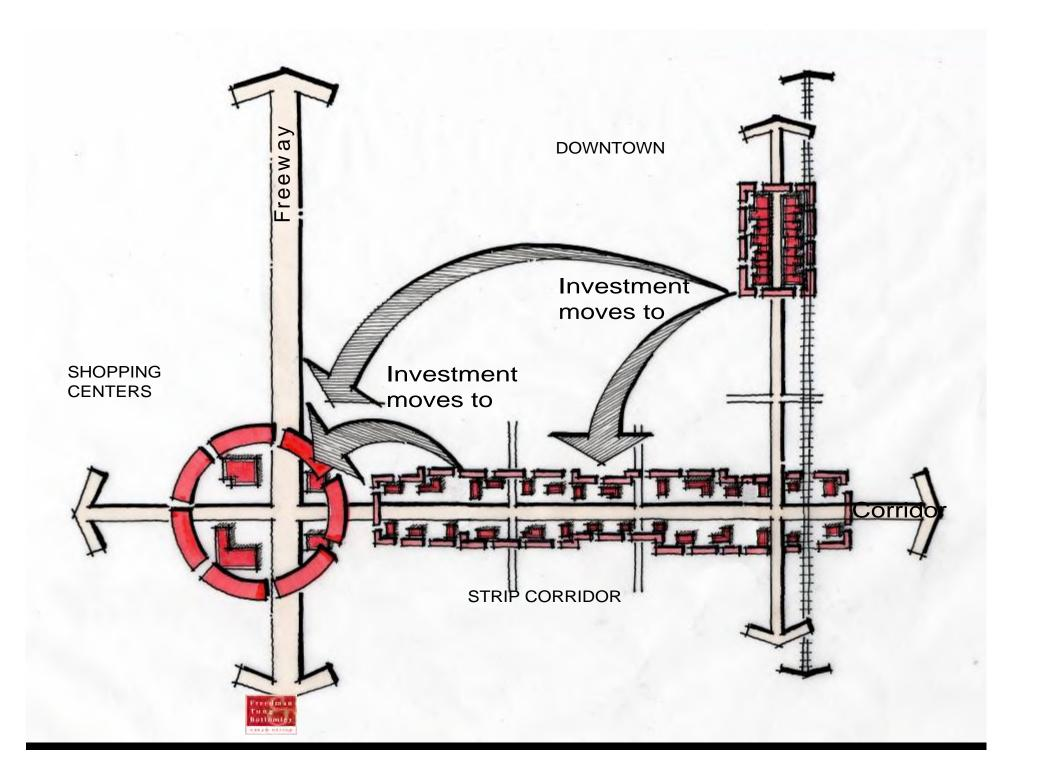




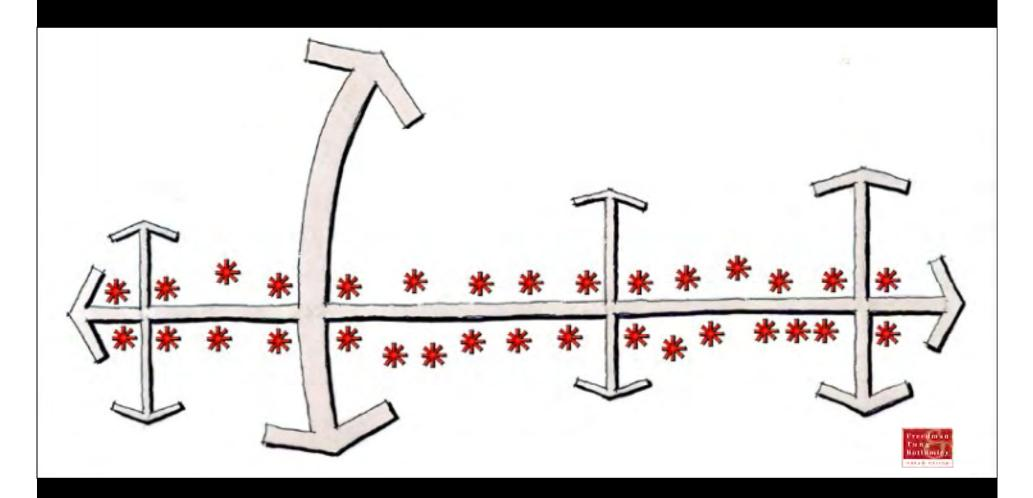
Creative partnering for infill projects replace ill-conceived "Super Blocks





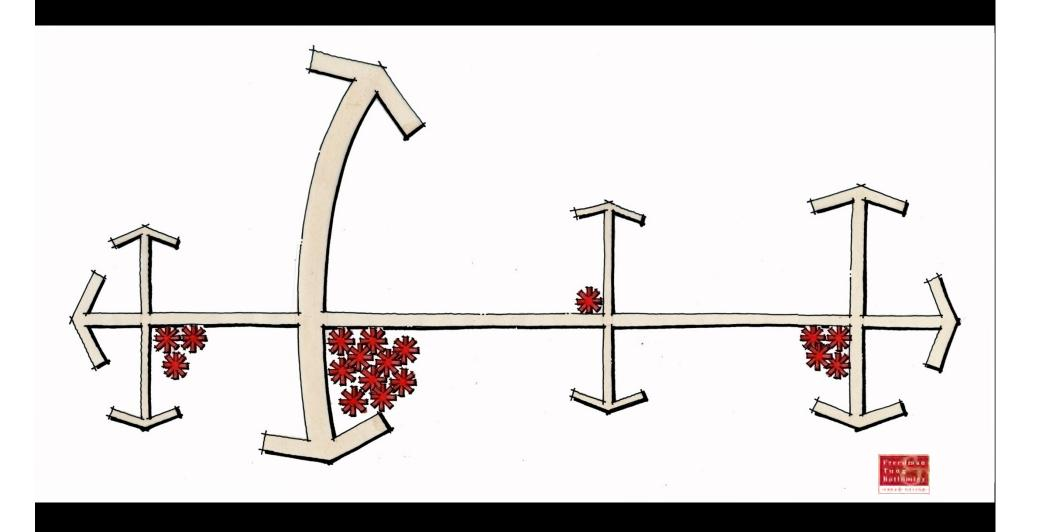


"The Strip"



A linear pattern of commercial development along suburban arterial roadways

Falling out of Favor: Linear Strip format





The *Illustrative Plan* (above) is the result of this planning approach; it shows the hypothetical buildout of the corridor, locating building footprints (new and existing), open space, and parking areas. The corridor was divided into four study areas, the Western Gateway, the Neighborhood Center, the Village Center, and the Town Center. Each area has it's own unique characteristics and challenges which were addressed.

Quick sketches were done to study buildings that would result from the hypothetical building footprints in the Illustrative Plan, combined with the proposed height limits in the study areas and potential architectural regulations of the new code.

Integrated Transport Strategy for Tauranga

This Transport Strategy will be successful when all Tauranga citizens find it easy to travel around the city safely by any form of transport; and when people making choices about the way they travel they have the full knowledge of the consequences of those choices.







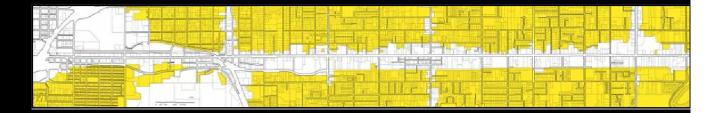
Plan the corridor retail as part of a supportable city & regional hierarchy of centers



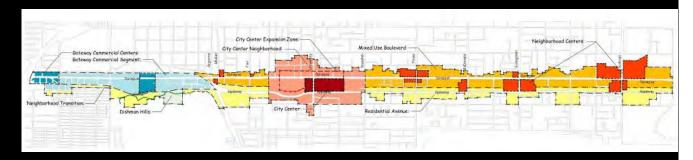
Pre-existing Zoning – retail permitted



Supportable Pattern of Centers



Pre-existing Zoning – residential permitter



Courtesy of Michael Freedman



New Pattern of Centers & Segments

Real Centers are nodes of accessibility



Real Centers are Walkable





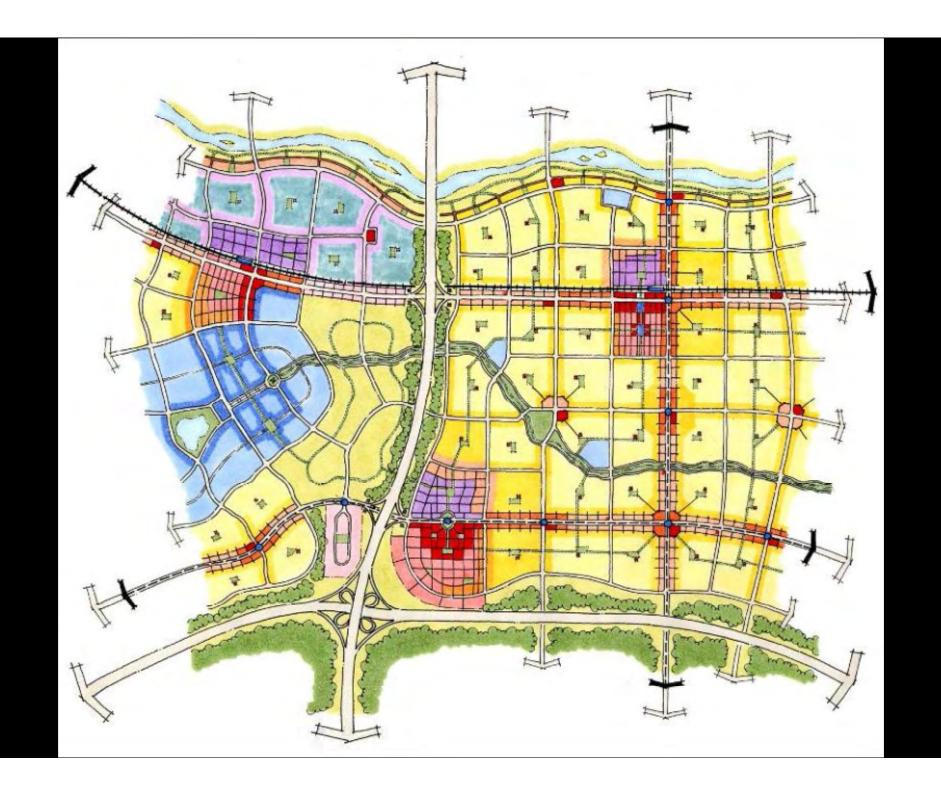
\$5-15/sq ft

\$25-50/sq ft


Real Centers center around the neighborhood/city/region's primary public and civic spaces







Reframing Key Transportation Conventions DESIGN TRAFFIC - Interpreting the Results














Highway 93, Missoula, Montana **USA**


Canada


Marine Drive, Dundarave, B.C.



Bridgeport Way, University Place, Washington




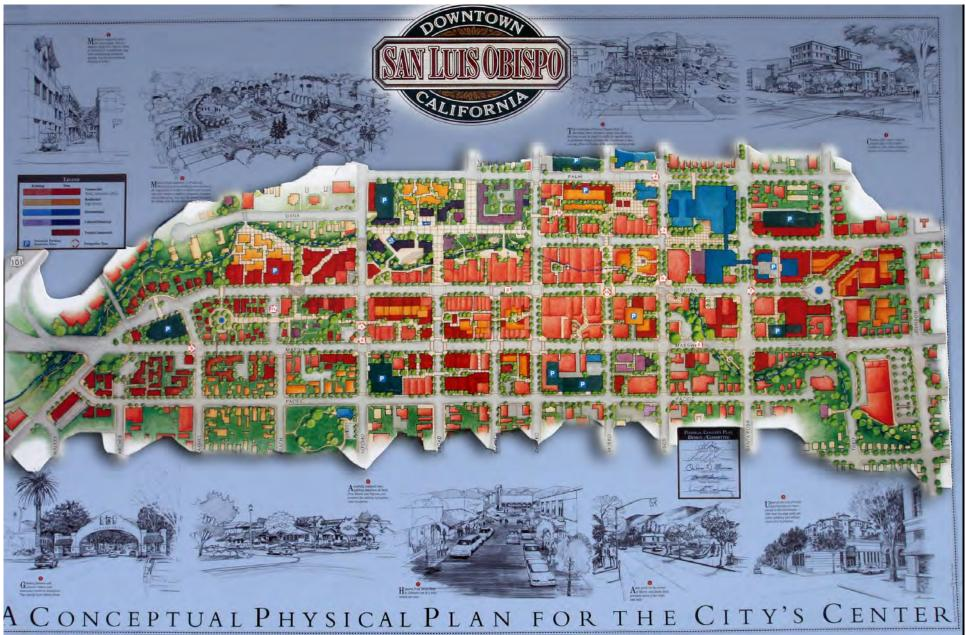




Hurley looking west near Greer Elementary School








Before and After

Espanola














South Beach, Florida

Ocean Drive

West Palm Beach Florida








West Palm Beach, 1994


Charrette Team














West Palm Beach, Florida


Clematis







La Jolla Boulevard, Bird Rock, San Diego, California









Thanks, Dad For Everything

In Memoriam

Fire Chief, Ralph Burden 1915- 2000



