

Chico, CA Nord Avenue



Chico, CA Nord Avenue





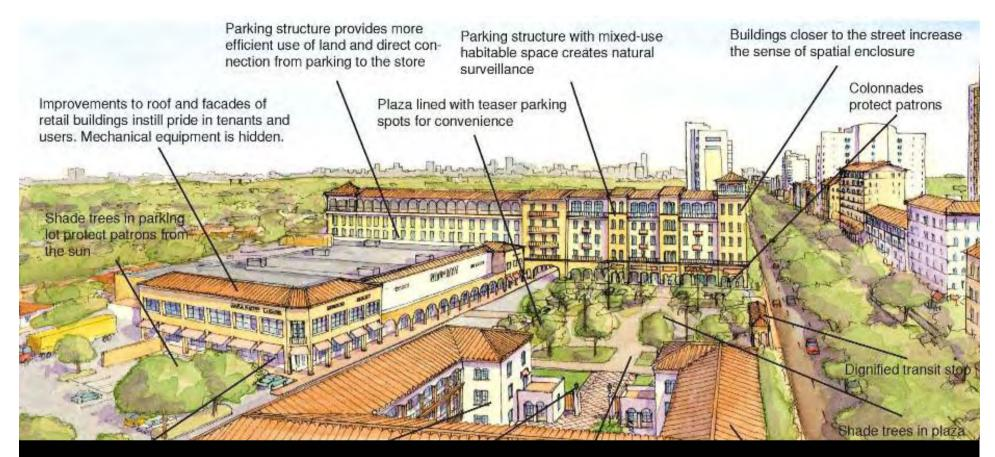
Walls come down and buildings honor streets






Buildings no longer "moon" the street





Strip centers are replaced with town squares, destinations are a walkable scale





Empty "placeless" space becomes lovable and loved.





Streets undergoing reconstruction become attractive, respectful and function for all users



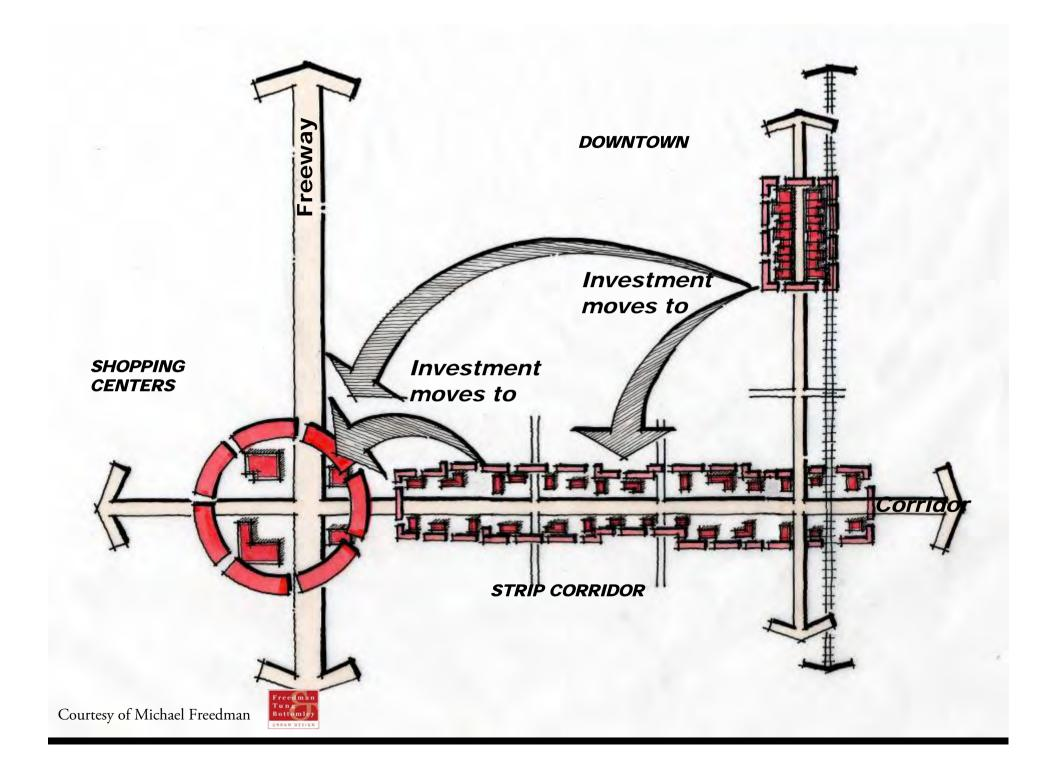


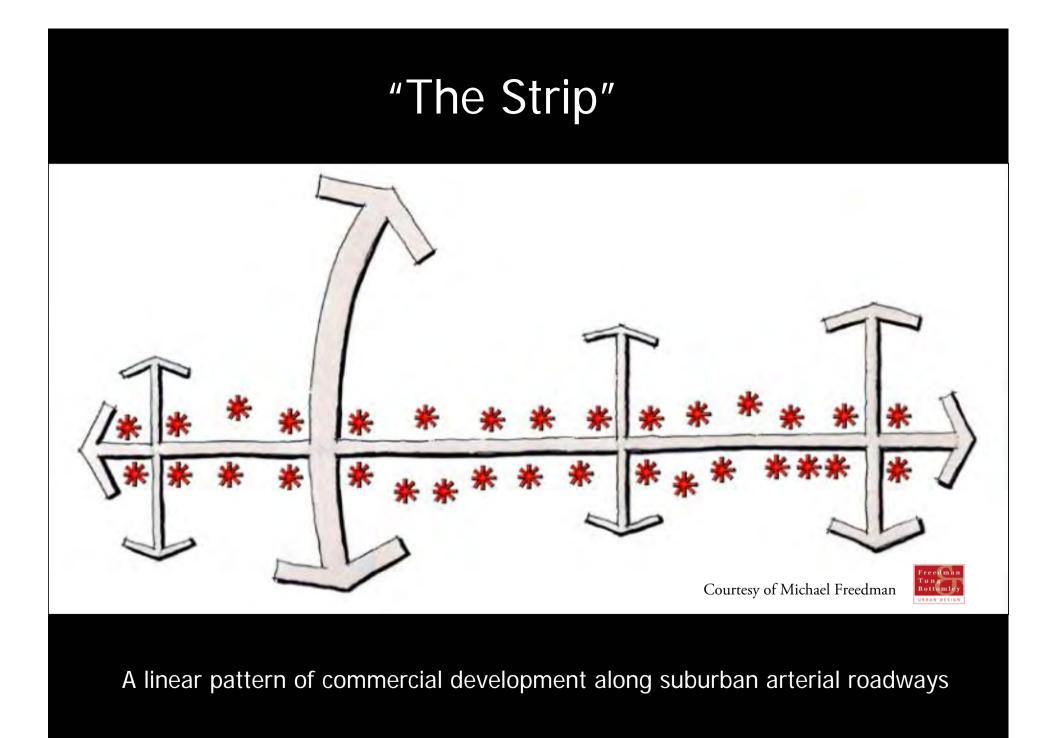
Creative partnering for infill projects replace ill-conceived "Super Blocks



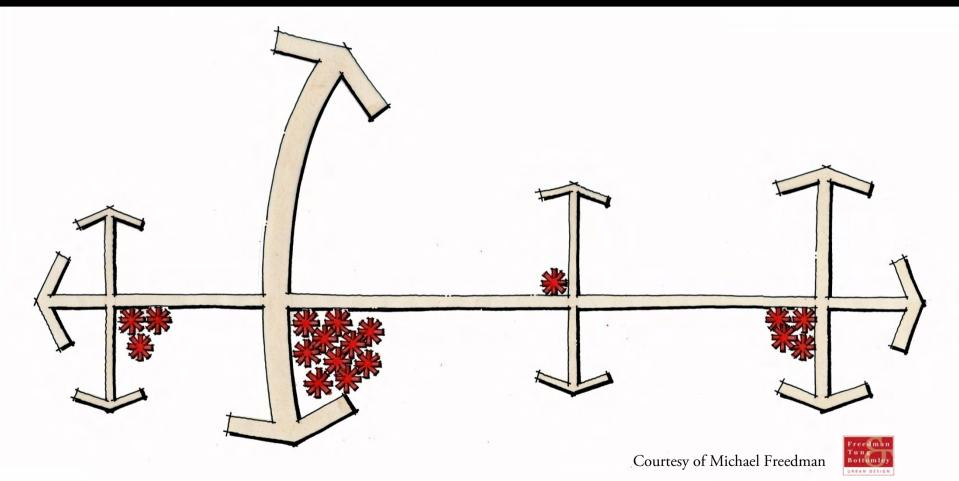


Steve Price, Urban Advantage





Falling out of Favor: Linear Strip format







The *Illustrative Plan* (above) is the result of this planning approach; it shows the hypothetical buildout of the corridor, locating building footprints (new and existing), open space, and parking areas. The corridor was divided into four study areas, the Western Gateway, the Neighborhood Center, the Village Center, and the Town Center. Each area has it's own unique characteristics and challenges which were addressed.

Quick sketches were done to study buildings that would result from the hypothetical building footprints in the Illustrative Plan, combined with the proposed height limits in the study areas and potential architectural regulations of the new code.

Integrated Transport Strategy for Tauranga

This Transport Strategy will be successful when all Tauranga citizens find it easy to travel around the city safely by any form of transport; and when people making choices about the way they travel they have the full knowledge of the consequences of those choices.



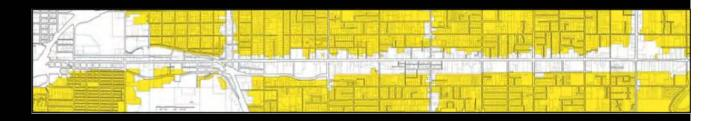
Plan the corridor retail as part of a supportable city & regional hierarchy of centers



Pre-existing Zoning – retail permitted



Supportable Pattern of Centers



Pre-existing Zoning – residential permitter





New Pattern of Centers & Segments

Real Centers are nodes of accessibility



Real Centers are Walkable

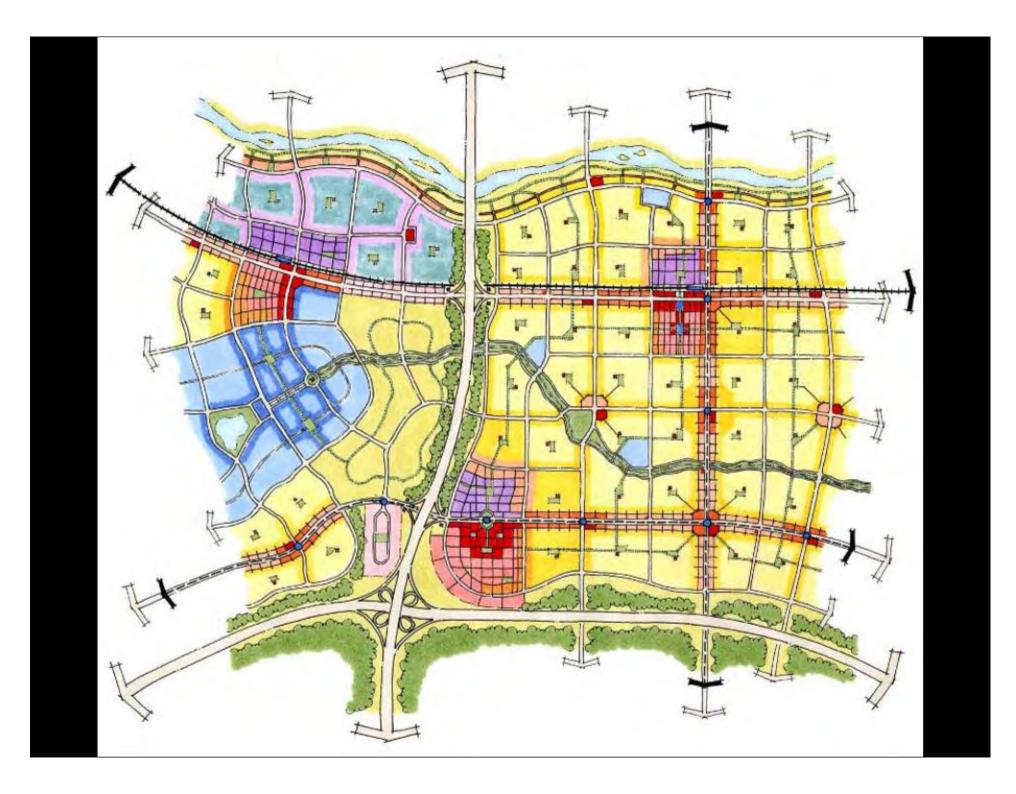


\$5-15/ sq ft

\$25-50/ sq ft

Real Centers center around the neighborhood/city/region's primary public and civic spaces






Reframing Key Transportation Conventions DESIGN TRAFFIC - Interpreting the Results



Capacity of Streets






Highway 93, Missoula, Montana USA

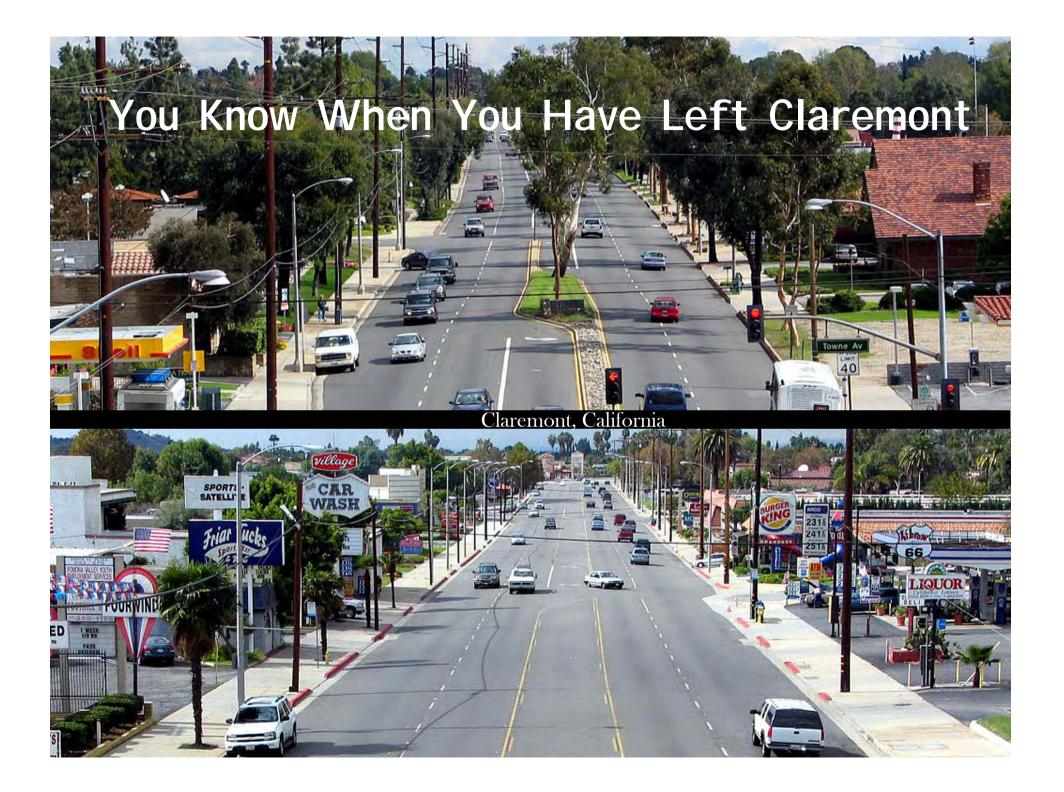
Canada

Marine Drive, Dundarave, B.C.



Bridgeport Way, University Place, Washington






	<image/>		
Bike lane & wider sidewalk with textured parking bays			
median/CTL	11.5'11traveltrav		parking walking

Hurley looking west near Greer Elementary School









A CONCEPTUAL PHYSICAL PLAN FOR THE CITY'S CENTER


Before and After


Espanola



















West Palm Beach Florida







West Palm Beach, 1994 Charrette Team








Ian Lockwood, P.E. West Palm Beach


LIVABLE STREETS




West Palm Beach, Florida


Clematis







La Jolla Boulevard, Bird Rock, San Diego, California









Thanks, Dad Thanks, Dad For Everything

In Memoriam Fire Chief, Ralph Burden 1915-2000



If you were to ask me "What is the Greatest Thing in This World, What would I Say?

He Tangata, He Tangata, He Tangata

> It's The People, It's The People, It's The People.