

Living Streets Aotearoa Double the Feet on the Street Street Layouts for Walkable Cities

Jan McCredie 6th August 2008 Group Manager: Urban Design Manukau City Council

Knowledge and Understanding Maatauranga me te moohlotanga Achievement Whaainga ki toona tutukitanga Accountability Whakatau tika

Contents



- City Components
- How People See
- The Traditional City
- The Change
- The Dead Worm Subdivision
- Comparison
- Intensification

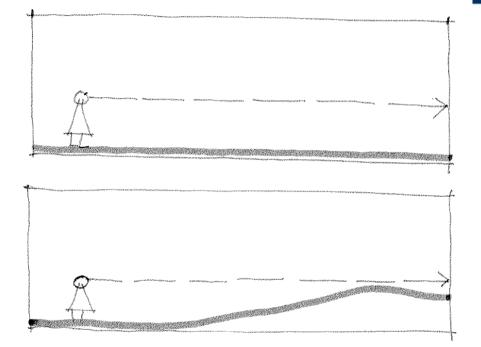
Urban Areas

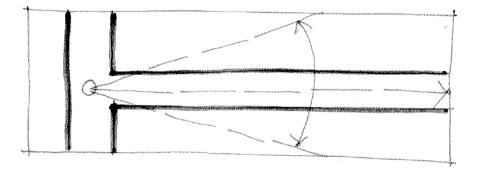



- Urban Areas are made up of:
 - Topography (the Land)
 - Space (the Streets 80%)
 - Buildings

How People See....









The Traditional City Rome





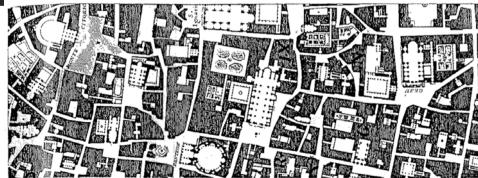


Figure 4-2. Giambattista Nolli. Map of Rome. 1748. Nolli's map graphically illustrates the figure-ground relationship of a traditional city where public civic space is carved out of the private tissue. (See also fig. 3-2.) The predominant field is a dense continuous mass, allowing open space to become a figural void.

Why Grids are Great




- Benefits of (Straightish) Grids:
 - Sight
 - Distance
 - Choice
 - Legibility
 - Identity
 - Variety
 - Meeting Places
 - Apparent Density
 - Scale

Barcelona








The Melbourne Grid





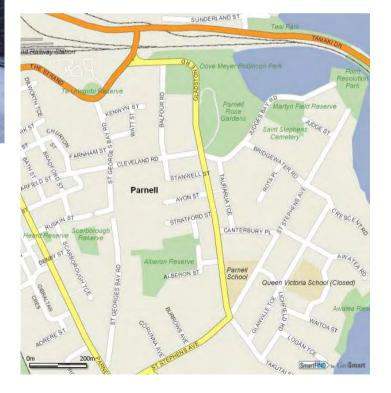
Parnell











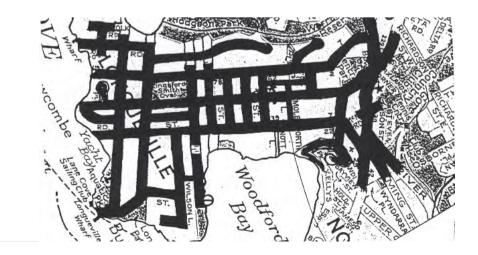
Longueville, Sydney












Devonport

Rotorua








Sydney







Pyrmont, Sydney









Squares and Meeting Places: Sienna







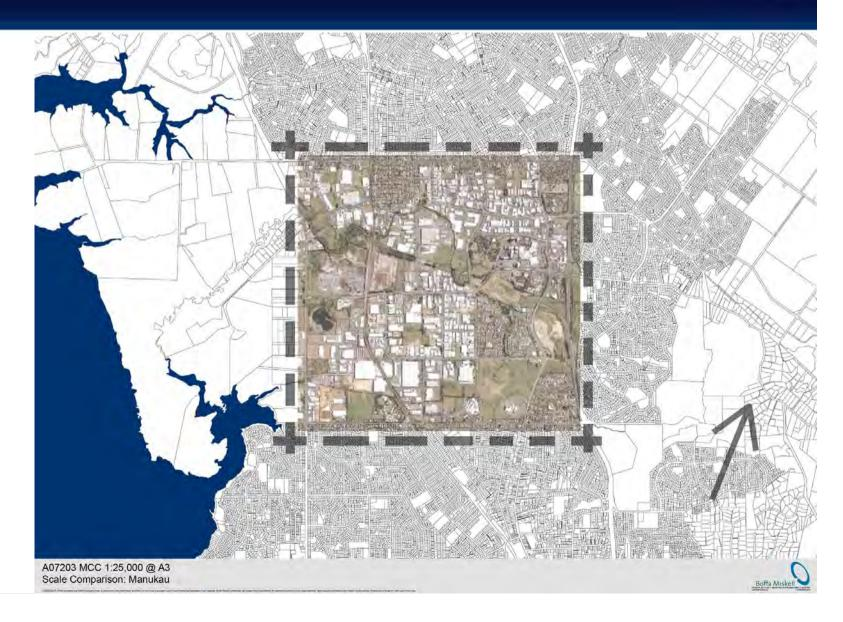
Intersections as Meeting Places





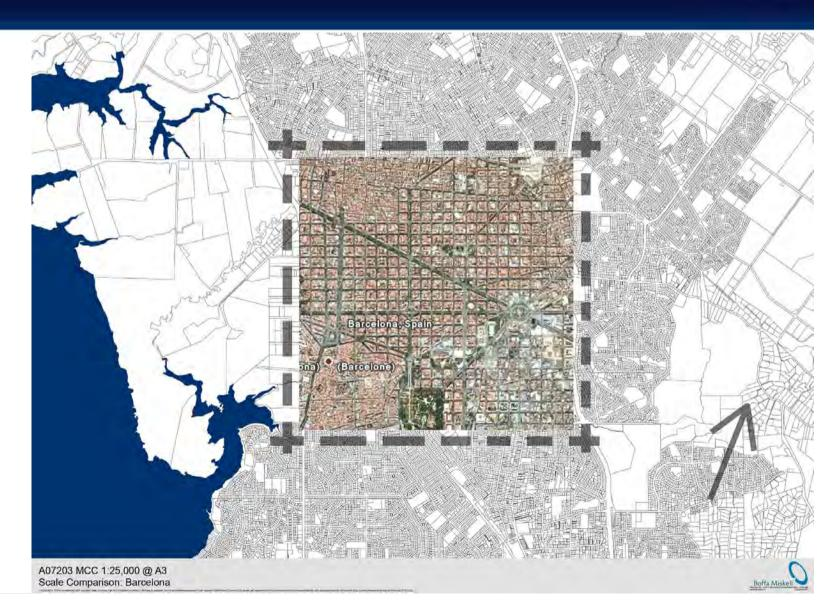
Scale





Scale





Scale















The automobile has not merely taken over the street, it has dissolved the living tissue of the city. Its appetite for space is absolutely insatiable; moving and parked, it devours urban land, leaving the buildings as mere islands of habitable space in a sea of dangerous and ugly traffic. -James Marston Fitch, historic preservationist (1909-2000)





Paris






Toulouse



Complete Separation - Topography, Space & Building





Auckland











THE ROMAN'S ROAD BUILDING SCHEME WAS GOING TO PLAN UNTIL THEY DISCOVERED CIDER.

Dead Worm Subdivision




Australia




New Zealand








Te Kaunihera o MANUKAU City Council












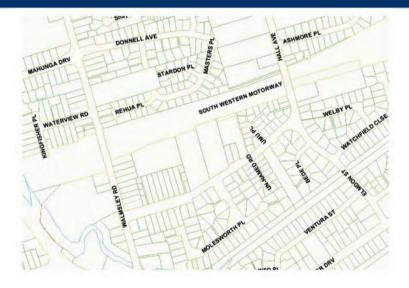







Intensification: Traditional Street Blocks










Intensification in Dead Worm Subdivisions MANUKAU City Council demoli off ram 15 000 15 000 upgrade intersection -major entry to Mangers 12 000 16 000 XIIHIIIIII

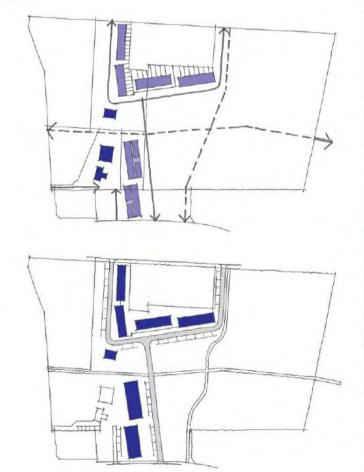
Regent Street & Park London





Intensification around Parks







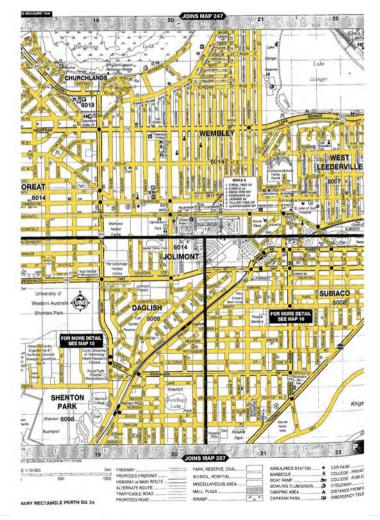
Proposed street pattern Gallaher block

Relationships Gallaher block with surroundings

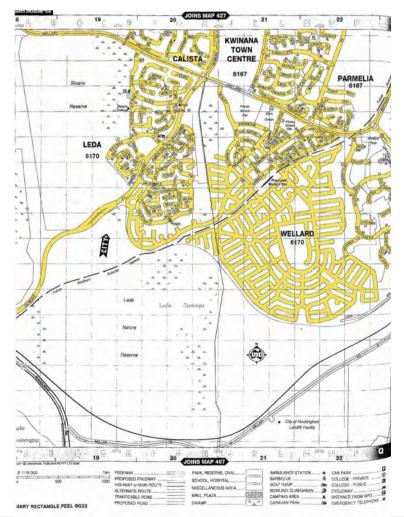
Comparison of Traditional & New Urbanist Grid



Traditional



New Urbanist



The Future???





"I believe in the city of the future....It is a place where the fragments of something once broken are recomposed."

Aldo Rossi



City Council

Private Bag 76917 Manukau City 2104 New Zealand **Ph** +64 9 263 7100 www.manukau.govt.nz

Knowledge and Understanding Maatauranga me te mochlotanga Achievement Whaainga ki toona tutukitanga Accountability Whakatau tika