
Different ways to map a walk



Celia Wade-Brown

Today

Online tools to help map a walk

NOT

- what data to collect
- who to consult
- what is a good walk
- why walking is wonderful!



Content

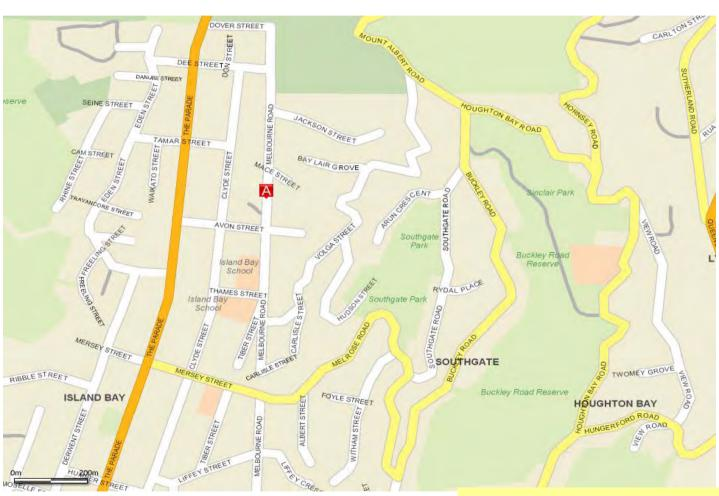
- What is GIS?
- Google Earth & GoogleMaps
- MapMyWalk
 - Searching for walks
 - Mapping your own walk
 - Telling others
- National data issues
- Technology for visual impairment



Geographic Information Systems

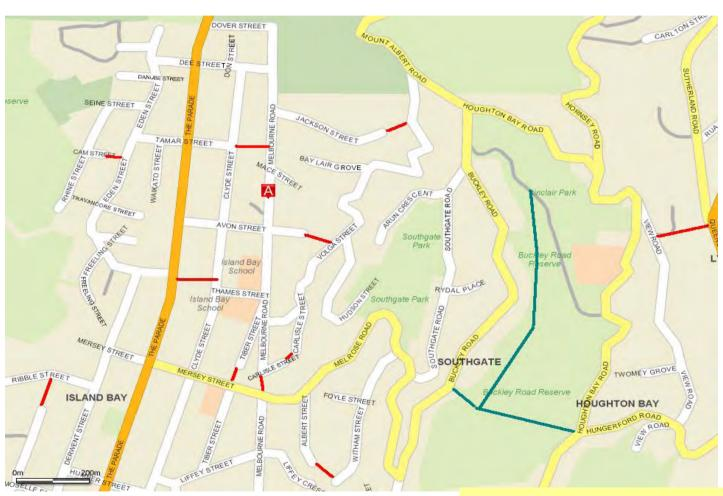
- Objects
 - Sewer lines, cathedrals, houses, volcanoes
- Location
 - Latitude & Longitude & Elevation
- Address
- User modification
- Public or private e.g. rare plants

Why build your own map?



Standard online street map

You know your area best!



Foot access added



ilk 7: Urban Motorway secrets

tegory: Moderate walk with some steps

V T K ri w

Leave Plimmer statue at 12.30 pm.

Walk up Plimmer Steps, up Boulcott St and turn right into The Terrace. Cross The Terrace at the lights and go down the path south of the motorway exit.

Keep left across the car park, walk past the Clifton stop on the Cable Car and then right along part of the original motorway walks. Follow the lower branch of the walkway below Clifton Tce under Aurora Terrace to Bolton St. Cross and enter the cemetery at Easdale St. Cross the motorway over the Denis McGrath bridge, through more roses and down to Bowen St.

Carefully cross over Bowen Street, wind through a car park and up wooden steps to Hill St, cross Hill St and walk a short distance down Hill St and then left into Selwyn

Tce. Take time to be seemed at the top of the Terrace and then take path down to the Motorway walkway

dge which takes you to Tip t runs between two ho Poplar Grove. The

Poplar Grove. The

n right and walk

A long list of company of the long list of the lo

road, plans

A long list of directions is tricky to write AND to follow OR to modify!

hen back down the ce, emerging by the oodward St.

down the Grove

Road (by dairy). Just south of the dairy is a narrow path

walk a short distance along Grant Road and turn lef

Urban Motorway in the was to be bisected by the new strian access as possible. James

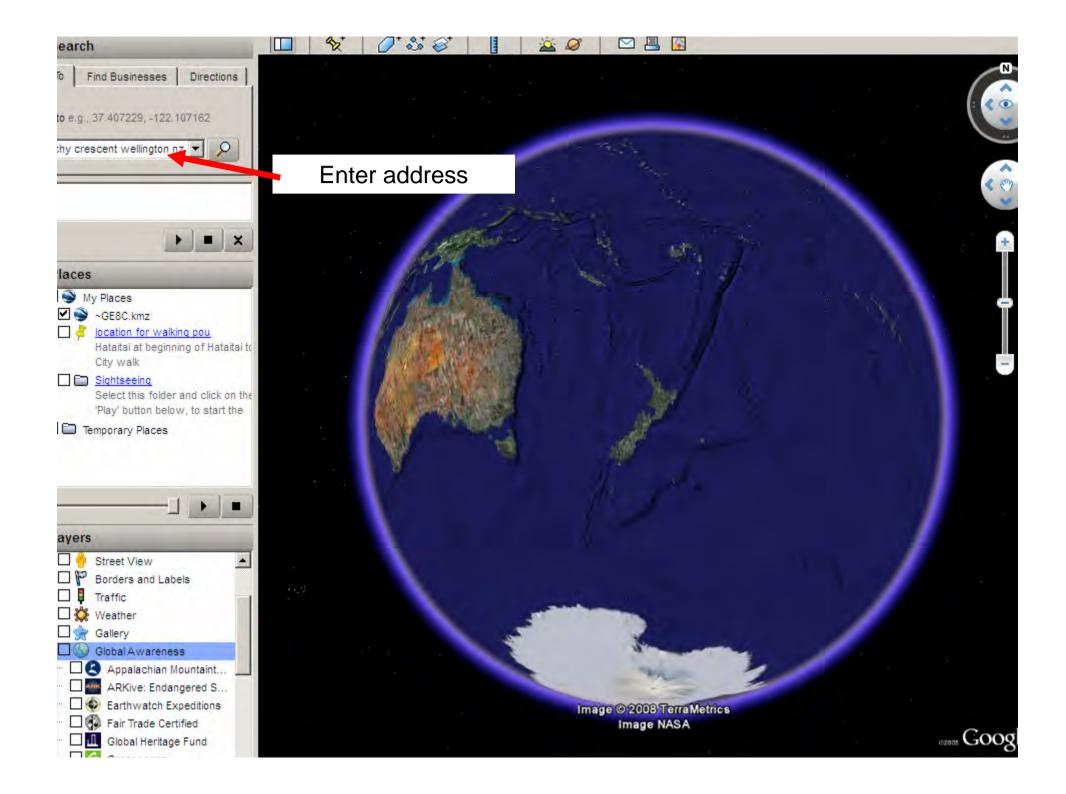
Beard, the architect, sum ives nearby. The walks are on Transit owned land which is maintained by Wellington City Council. Signage has recently been improved. Living Streets Aotearoa intends to produce a booklet showing the connections along the Wellington urban motorway.



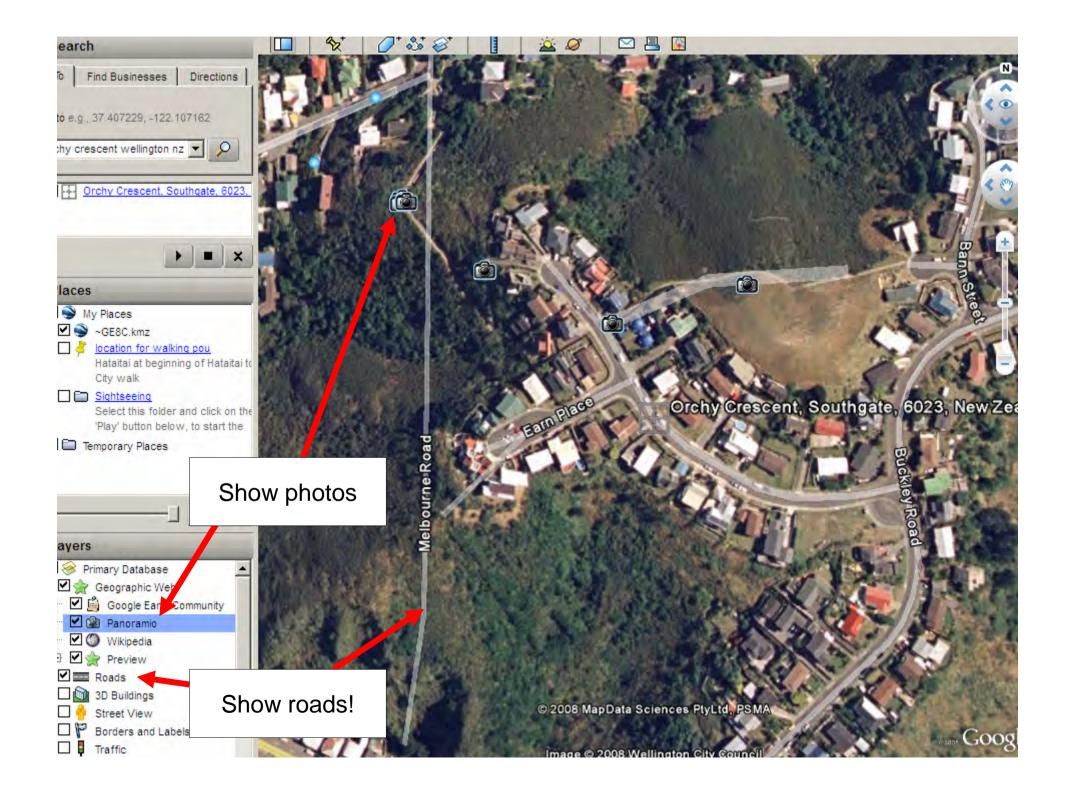


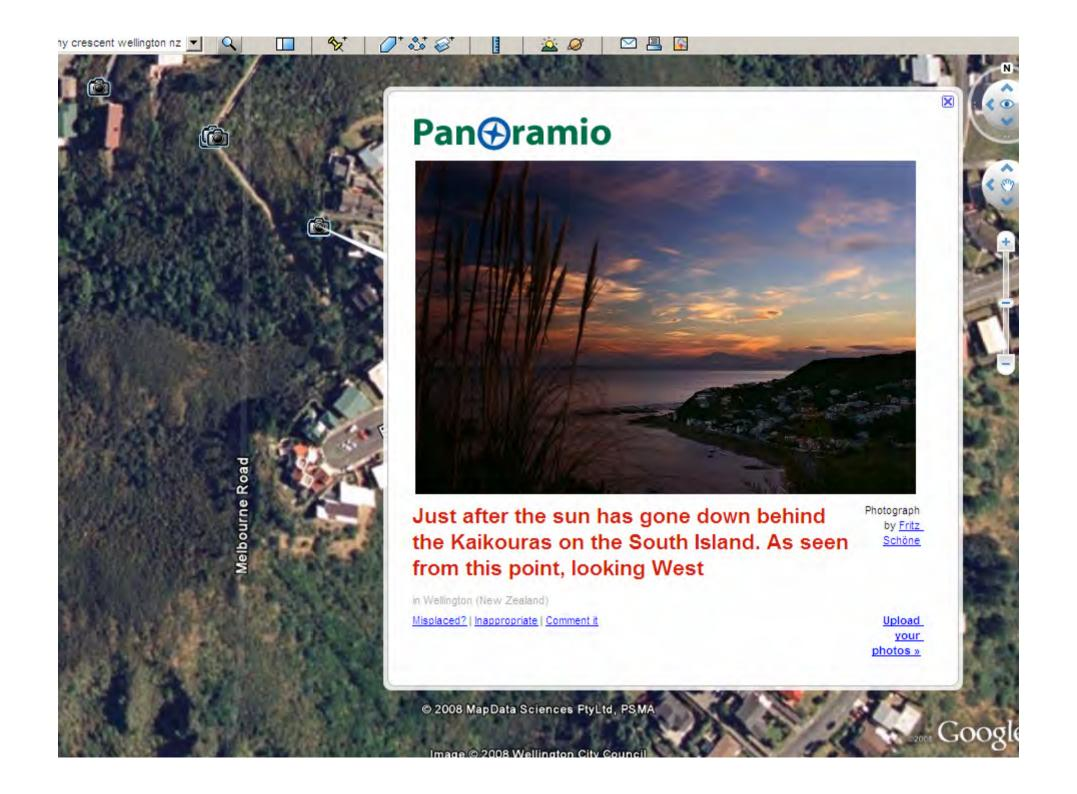
Google Maps & Google Earth

- Google Maps covers most of world
- Google Earth based on satellite and aerial photography
- Google Earth needs to run on your PC
- Download latest (4.3) Google Earth earth.google.com
- Some organisations don't allow download of Google Earth
- MapMyWalk uses Google Maps and, optionally, Google Earth









MapMyWalk

- An application that uses Google data
- One of a set
 - Map My Run
 - Map My Kayak
 - Map My Ride
- Free to use & search
- Sign up needed to add walks
- Advertising & Premium version
- Loops, elevation, private/public, groups, forums +





IND WALKS AND WALKING ROUTES

se the form below to search for walks in your city or across the globe! Type in a location (ex., 'San Diego, CA'), a pcode (ex., '90210'), or a keyword (ex., 'Dallas Marathon') to get started.

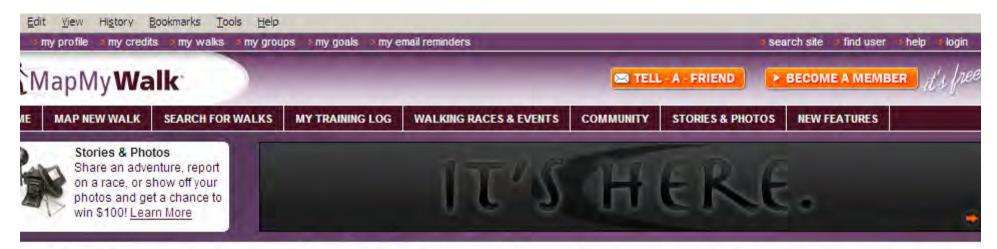
vent coordinators, participants, and just about anyone can now Submit an Event for Free! new!

ou can also search **directly on the map!** On the <u>map</u>, click the 'Search' menu item. You can then enter in the type routes you are looking for and the radius to search from the center of the map.

ocation	
i.e., "San Diego, CA", "92109", "London, UK", etc.)	
Keyword	
Living Streets	
living streets	
Walk 🔻	
wark	
Display Events Only?	







0 Comments

23 Views

Read | Add

Bookmark Me

Tell-A-Friend

Add to Group

/ING STREETS AOTEAROA LUNCHTIME WALK -- WALK 1: WALK TO RAWHITI TERRACE VIA
JMUTOTO WATERFALL (1.68 MI.)

ELLINGTON, NEW ZEALAND



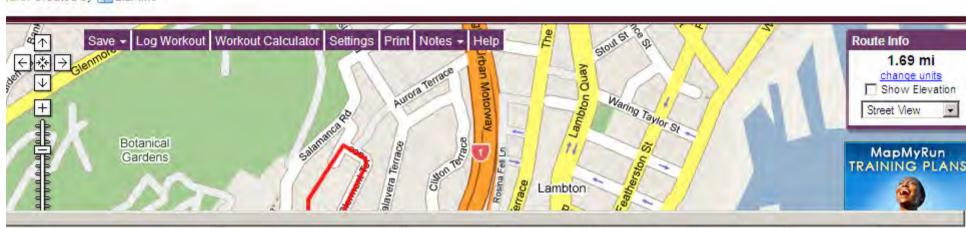
c. http://www.mapmywalk.com/walk/new-zealand/wellington/210633791140

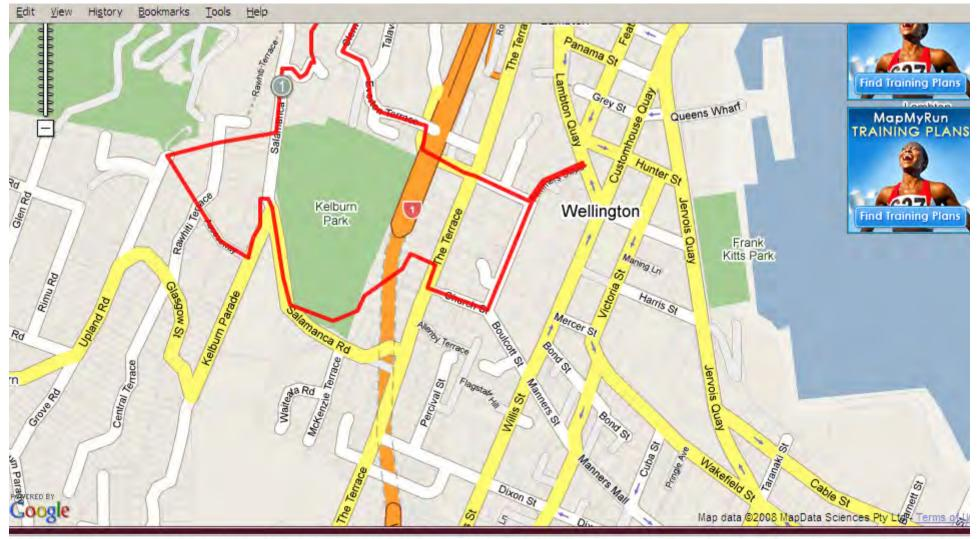
the URL above to link to this route from your website or embed this map in your blog.

id this walk Description | View this Route in 3D (Google Earth)
I more Walks or Map New Walk in Wellington, New Zealand

DD THIS MAP TO YOUR WEBSITE OR BLOG

BLIC: Created by A LizFlint



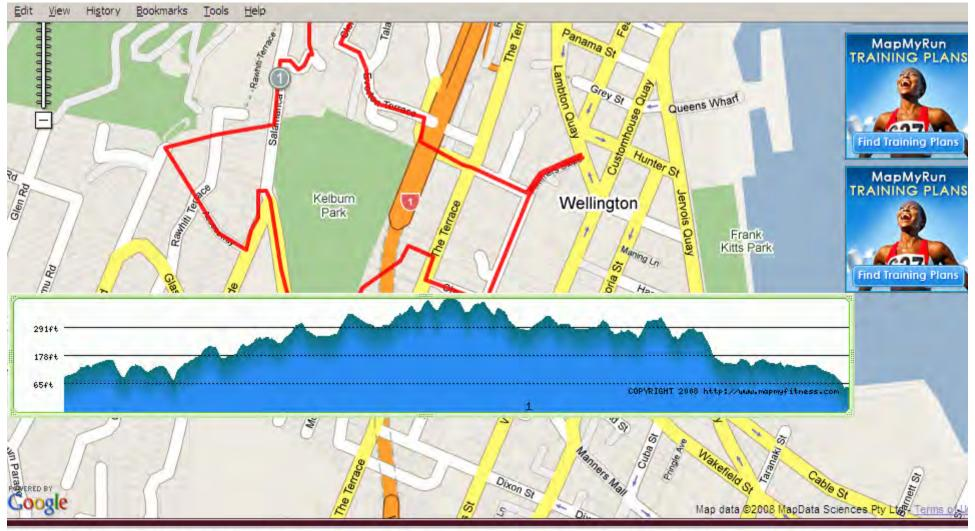


AIMER: MapMyFitness, com and the author of this route make no warranties as to the conditions, safety, distance accuracy, or suitability for walking, running, or cycling of this route. Walk, Run, or Ride at your

escription

ategory: This walk has a lot of steps

eet at Plimmer Statue at 12:30 pm; walk up Plimmer Steps to the memorial seat to John Plimmer. Cross Boulcott St and walk down Boulcott until you reach Church St. Walk up the Church St steps to The Terrace. Cross over to the other side of The Terrace.

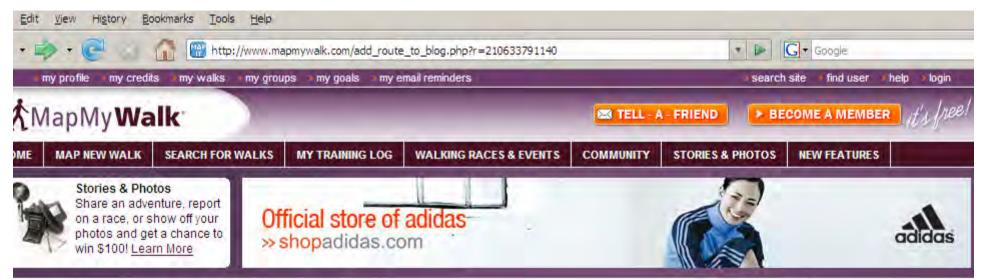


AIMER: MapMyFitness.com and the author of this route make no warranties as to the conditions, safety, distance accuracy, or suitability for walking, running, or cycling of this route. Walk, Run, or Ride at you sk!

escription

ategory: This walk has a lot of steps

eet at Plimmer Statue at 12:30 pm; walk up Plimmer Steps to the memorial seat to John Plimmer. Cross Boulcott St and walk down Boulcott until you reach Church St. Walk up the Church St steps to The Terrace. Cross over to the other side of The Terrace.



DD MAP TO YOUR BLOG OR WEBSITE

iew Route

ow it is easy to insert your walking routes into any web page or blog post!

le have two different ways to do this:

ption #1: Embed a Map in your Website or Blog (Watch How-To Video)

ption #2: Add a Button Link to your Website

PTION #1: EMBED A MAP IN YOUR WEBSITE

ist copy and paste the following into the HTML of your page:

arge Version

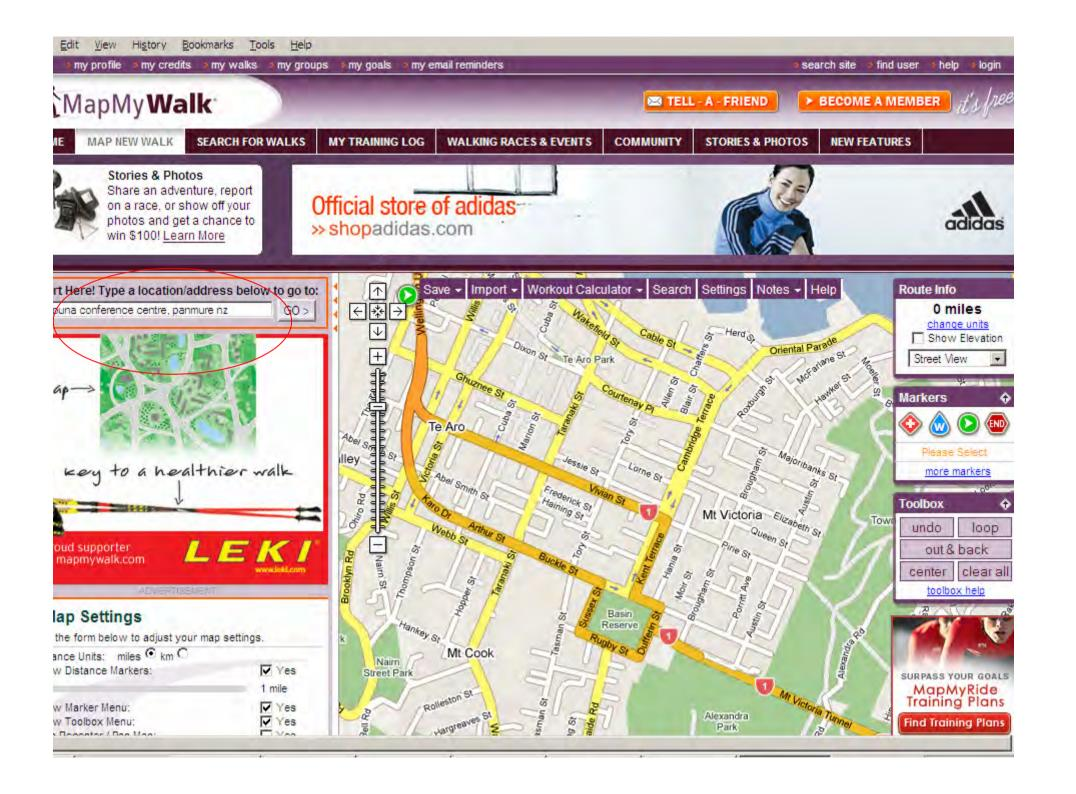
Copy Code Below to Clipboard (IE Only) >

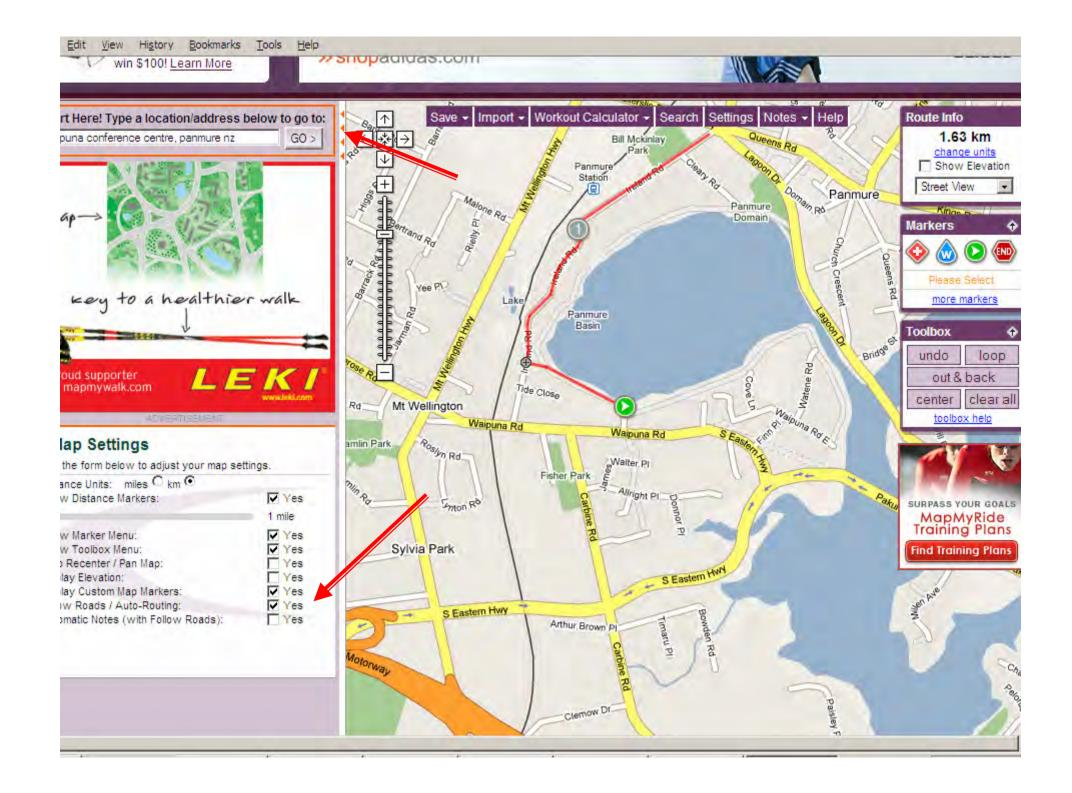
iframe

rc="http://js-dev.mapmyfitness.com/embed/blogview.html?r=c2e1d6065df028d12c19f eight="700px" width="100%" frameborder="0">Living

treets Aotearoa Lunchtime Walk -- Walk 1: Walk to Rawhiti Terrace via



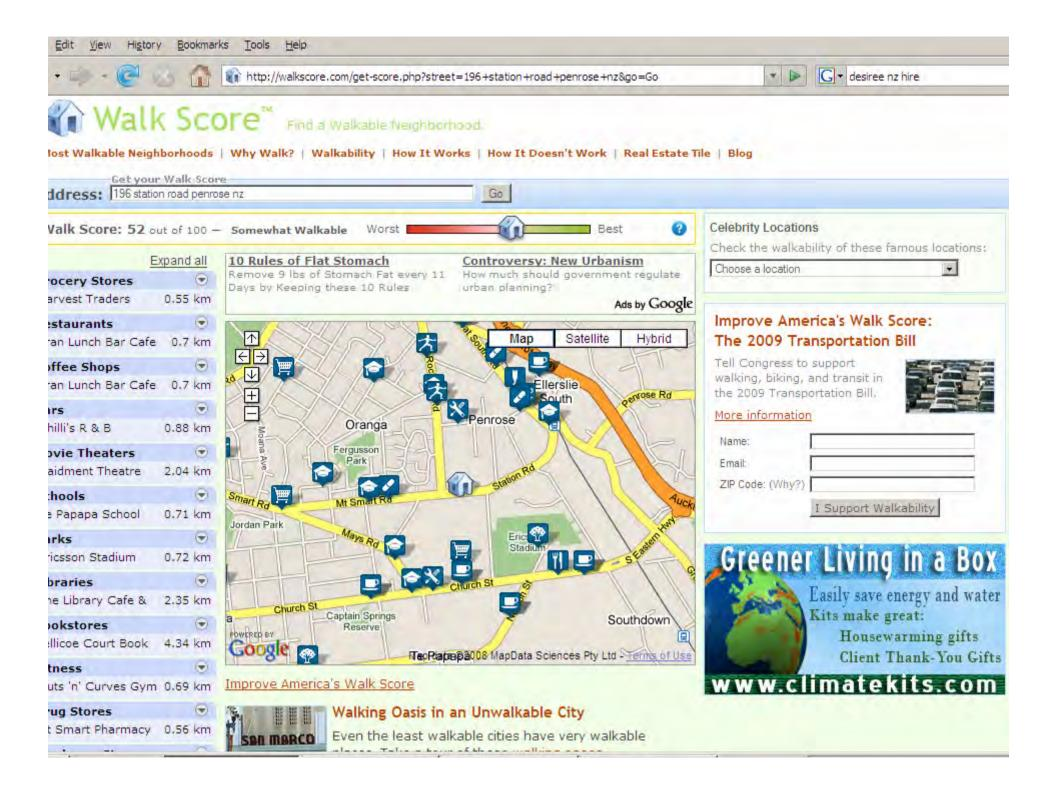




Many other maps and applications

- GoogleMaps walking directions
- Calorie consumption
- Dog exercise areas
- Accessible ATMs
- Journey planners
 - Metlink
 - MAXX
 - Metro
- Walkability ratings
 - Walkscore





GPS and visual impairment

- Phone
- GPS
- Directions
- Loadstone
 - RNIB
 - RNZFB
- Council data
 - Intersections
 - Bus stops
- More possibilities!





Need standard data across NZ



- Safety
- Accessibility
- Journeys across boundaries
- Promotion of facilities
- Public access
- Reduce cost to Councils

Still need signs and paper!

